

Ausable Bayfield Maitland Valley Source Protection Region

February 5, 2024

To: Implementing bodies of the Maitland Valley Source Protection Plan, via email

Subject: Source Protection Plan Public Consultation, Ontario Clean Water Act, Section 34 amendment Deadline for comments: March 14, 2024 at noon

On behalf of the Ausable Bayfield and Maitland Valley Source Protection Authorities, please be advised of the proposed updates to the Source Protection Plan for the Maitland Valley Source Protection Area. This notice of public consultation is being circulated to ministries, affected municipalities, and other implementing bodies as required under the Ontario *Clean Water Act, 2006* (CWA). The regulation requires the Source Protection Authority to consult with bodies responsible for the implementation of Source Protection Plan. The proposed updates are prepared as per section 34 of the *Clean Water Act, 2006* and the 2021 Technical Rules, with direction from the Region's Source Protection Committee.

The letter follows the pre-consultation notice circulated in January, 2024. The documents posted for pre-consultation remain unchanged.

The proposed updates include new technical work and revised vulnerable area maps to incorporate recent changes to the Century Heights and the Lucknow municipal drinking water systems. **There are no proposed policy changes to the Source Protection Plan**. However, the existing Source Protection Plan policies would now apply to the revised wellhead protection areas (WHPAs) for these two systems.

Following the consultation process, the proposed updates will be submitted to the Ontario Ministry of the Environment, Conservation and Parks (MECP) as an amendment under Section 34 of the *Clean Water Act, 2006*.

Summary of proposed updates to the Maitland Valley Source Protection Plan and associated Assessment Report:

 Revision to the Century Heights Wellhead Protection Area (WHPA) to include new municipal well #3 in the community of Saltford, Township of Ashfield-Colborne-Wawanosh

- 2. Revision to the Lucknow Wellhead Protection Area (WHPA) to reflect increased Permit to Take Water for the Lucknow drinking water system in the Township of Huron-Kinloss
- 3. Revisions to chapter 4 of the Maitland Valley Assessment Report to reflect the changes to the Century Heights and Lucknow drinking water systems, including updated risk assessment
- 4. Updated mapping for managed lands, livestock density and impervious surfaces as a result of the changes to the Century Heights and Lucknow WHPAs

The draft updated documents and revised maps can be accessed at this site: <u>https://www.sourcewaterinfo.on.ca/consultation/</u>

Comments regarding the proposed changes to the Source Protection Plan may be submitted via email to <u>dclarkson@abca.ca</u> or mailed to the address below. **Please provide any consultation comments in writing by noon of March 14, 2024.**

If questions arise, please contact DWSP Co-Supervisors, Donna Clarkson <u>dclarkson@abca.ca</u> 519-335-3557 ext.224 or Mary Lynn MacDonald <u>mmacdonald@abca.ca</u> 519-235-2610 ext. 247.

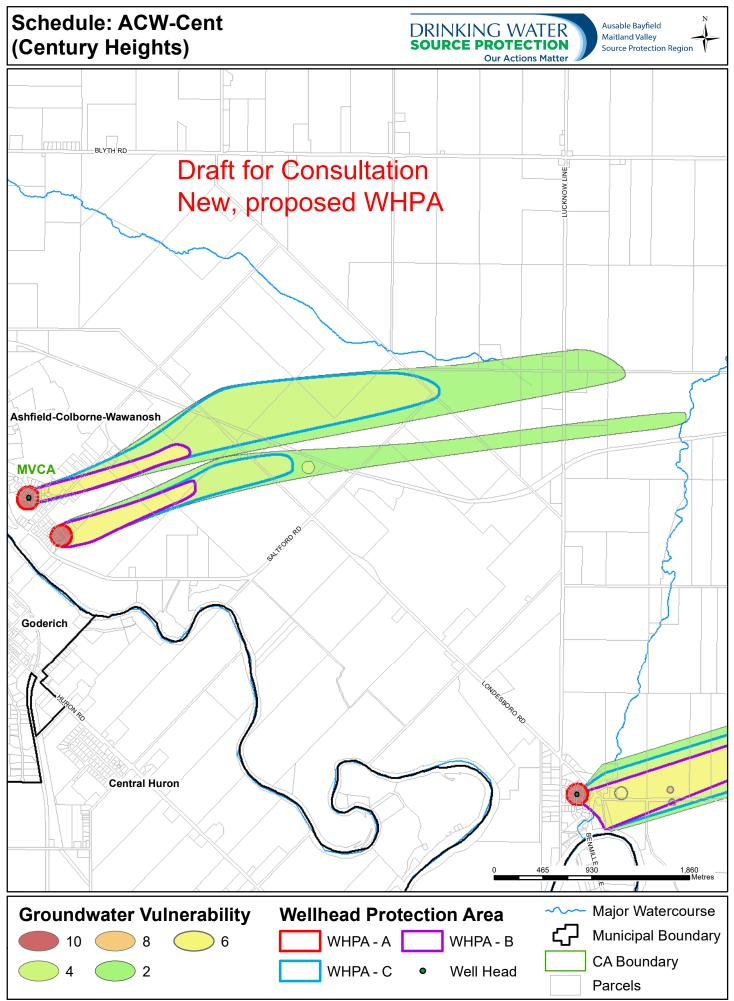
Sincerely,

Donne Clarkon

Donna Clarkson, Drinking Water Source Protection Co-Supervisor Ausable Bayfield Maitland Valley Source Protection Region c/o Ausable Bayfield Conservation Authority 71108 Morrison Line, RR #3, Exeter ON NOM 1S5

Enclosure (Maps of Century Heights and Lucknow WHPAs)

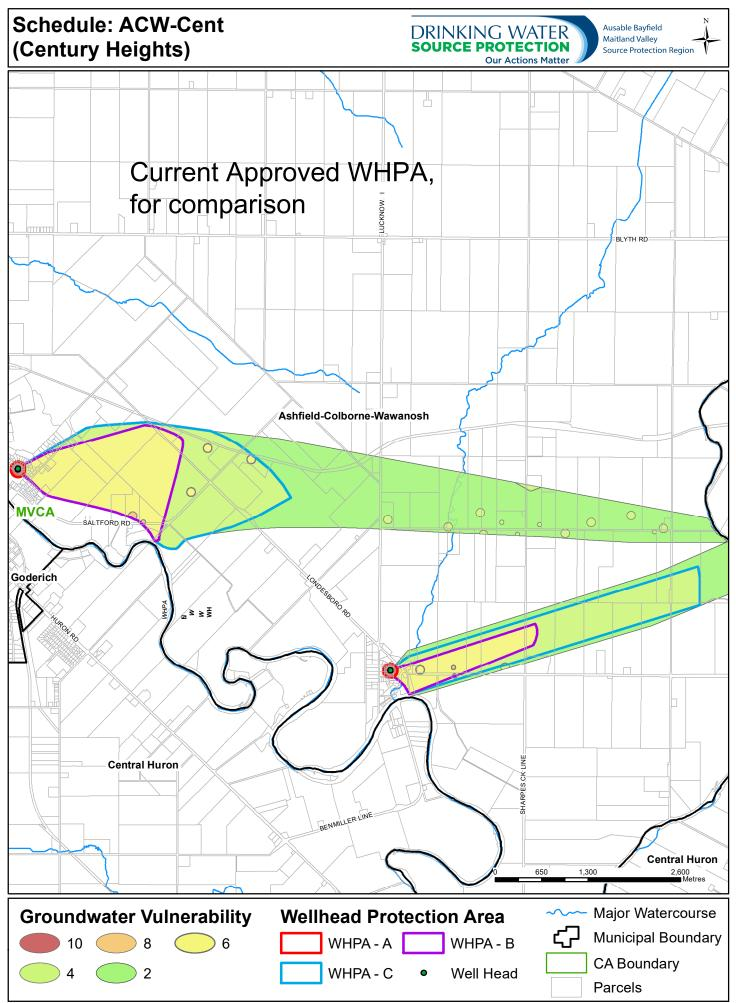
- 1. Draft updated Schedule: ACW-Cent (Century Heights Wellhead Protection Area)
- 2. Current approved Schedule: ACW-Cent (Century Heights Wellhead Protection Area)
- 3. Draft updated Schedule: HK-Luck (Lucknow Wellhead Protection Area)
- 4. Current approved schedule: HK-Luck (Lucknow Wellhead Protection Area)



Date: (2024-01-08) Produced by: Aaron Clarke

Path: Y:\Projects_MXDs\SWP\SPPMaps\MunicMaps.mxd

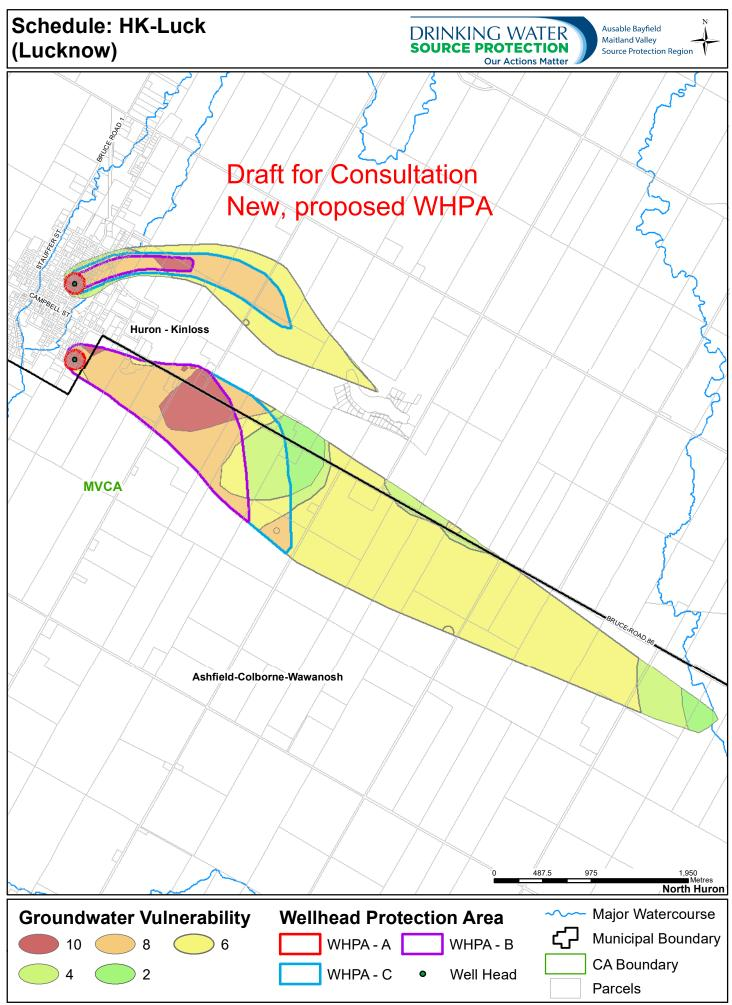
ABCA\MVCA GIS Services Copyright (c) King's Printer, This map is for illustration purposes only, It is not a legal survey Additional data layers supplied from Land Information Ontario and member municipalities



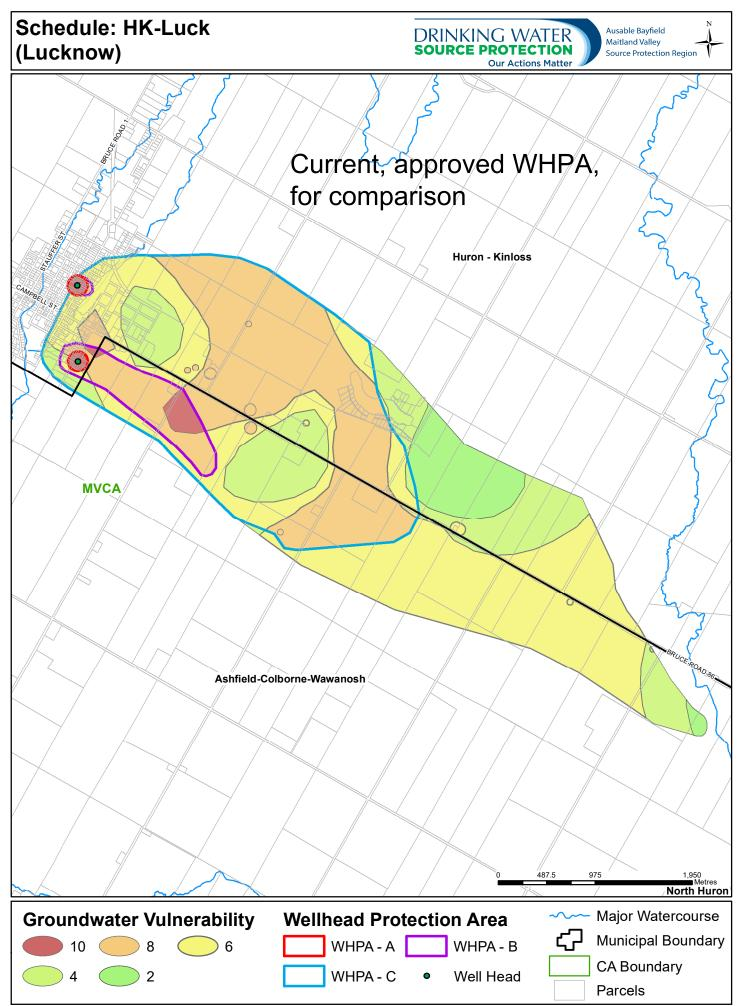
Date: (2022-05-05) Produced by: Aaron Clarke

Path: Y:\Projects_Mxds\SWP\SPPMaps\MunicMaps.mxd

ABCA\MVCA GIS Services Copyright (c) Queen's Printer, This map is for illustration purposes only, It is not a legal survey Additional data layers supplied from Land Information Ontario and member municipalities



Date: (2024-01-08) Produced by: Aaron Clarke Path: Y:\Projects_MXDs\SWP\SPPMaps\MunicMaps.mxd ABCA\MVCA GIS Services Copyright (c) King's Printer, This map is for illustration purposes only, It is not a legal survey Additional data layers supplied from Land Information Ontario and member municipalities



Date: (2022-05-05) Produced by: Aaron Clarke Path: Y:\Projects_Mxds\SWP\SPPMaps\MunicMaps.mxd

ABCA\MVCA GIS Services Copyright (c) Queen's Printer, This map is for illustration purposes only, It is not a legal survey Additional data layers supplied from Land Information Ontario and member municipalities